

DEPARTMENT OF COMMERCE, COMMUNITY AND ECONOMIC DEVELOPMENT

Division of Community and Regional Affairs

Creating a Public GIS Platform: The Alaska DCRA Data Portal

The New Community Database Online

Grace Beaujean

Presented to Alaska Smart Communities Forum
Nov 13, 2018



Communication and Presentations

Division of Community and Regional Affairs

Mission Statement: Promote strong communities and healthy economies.

Community Aid & Accountability

Local Government Assistance

Municipal and Community Policy & Research

The Research and Analysis Section provides community information resources and conducts research studies to support local government development, community planning, local capacity building, and rural policy development.

Access up-to-date information on AK communities

Compare communities within regional and topical contexts, and generate questions

Connect communities and decision-makers with place-based information

Capture trends with historic data

Create a more manageable system maintenance-wise to get back to research!

The Old CDO



Department of Commerce, Community, and Economic Development COMMUNITY DATABASE ONLINE

CDO

COMMUNITY INDEX

CDO FAQS

State of Alaska / Commerce / Community & Regional Affairs / Community Database Online / Community Index

COMMUNITY INDEX

CDO FAQs - Region Filter - To filter the community list, select a region type and region below.

Region Type: Please Select a Region Type

Select a community from the list below:

▼ A Adak Adak Station Afognak Akhiok Akiachak Akiak Akutan Alakanuk Alatna Alcan Border Aleknagik Aleneva Alexander Creek Aleutians East Borough Aleutians West Census Area Allakaket Alpine Ambler Anaktuvuk Pass Anchor Point Andreafsky Anchorage Anderson Angoon Aniak Anvik Arctic Village Atka Atmautluak Attu Station Auke Bay Atqasuk Ayakulik ▶ B ▶ C ▶ D ▶ E **▶** F ▶ G ▶ H ÞΤ **▶** J



The Old CDO



Department of Commerce, Community, and Economic Development
COMMUNITY DATABASE ONLINE

CDO

COMMUNITY INDEX

CDO FAQS

State of Alaska / Community & Regional Affairs / Community Database Online / Community Index / Community Info

Return to Communities list

COMMUNITY: AMBLER

Community Information General Overview 2010 Population and Housing Characteristics 2000 Population and Housing Characteristics 1990 Population and Housing Characteristics Income and Poverty Facilities, Utilities and Services Schools Municipal Officials/Employees Directory Community/Regional Contacts Information Business Licenses ANCSA - Alaska Native Claims Settlement Status Community Status Report



The New CDO (within the AK DCRA Data Portal)









Ambler, Alaska

Current Population: 284

Incorporation Date: 1971

Incorporation Type: 2nd Class City

Native Community Name: Ivisaappaat (Language:

Iñupiaq)

Native Community Name Translation: Their Red Ocher Source?

| Native Place Name Pronunciation: | • | 0 | 0:00 / 0:01 | |
|-------------------------------------|---|---|--------------------|--------------|
| English Pronunciation: | • | • | 0:00 / 0:03 | 49 —● |

Table of Contents

Culture and History
Geography and Climate
Demographics
Transportation

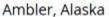




The New CDO (within the AK DCRA Data Portal)

DCRA Information Portal





No issues detected *

More information about population trends can be found here

Transportation

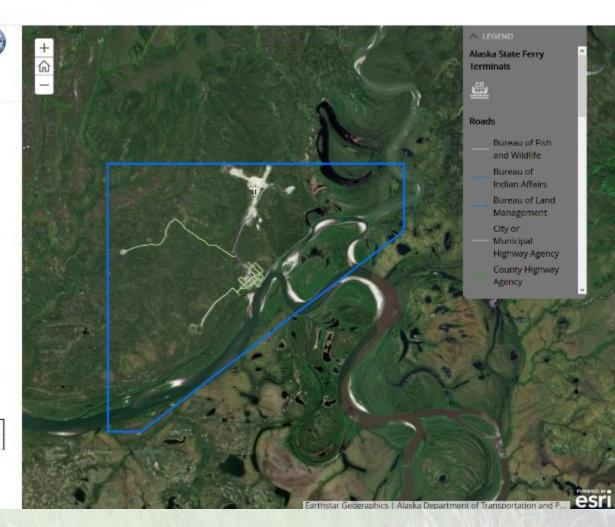
Back to Table of Contents

Ambler's major means of transportation are by barge, plane, small boat, and snow machine. There are no roads linking the city to other parts of the state. A state-owned lighted, gravel airstrip, with a gravel crosswind airstrip is located one and a half miles from the city. In addition, daily scheduled services are provided out of Kotzebue, and air taxis provide charter flights. Crowley Marine Services barges fuel and supplies to Ambler each summer. Boats are used for inter-village travel and subsistence activities. ATVs and snow machines are commonly used in winter.

Click on the icons in the map to see specific information about each airport or ferry terminal.

| Airport | Airport Code | | |
|----------------|--------------|--|--|
| Ambler Airport | AFM | | |

More detailed information about Transportation in Alaska can be found here.





The DCRA Data Portal

Welcome to the new Alaska Community Database Online

This new Community Database Online is a one-stop-shop for information resources about Alaskan Communities and Places of Interest in an interactive format.



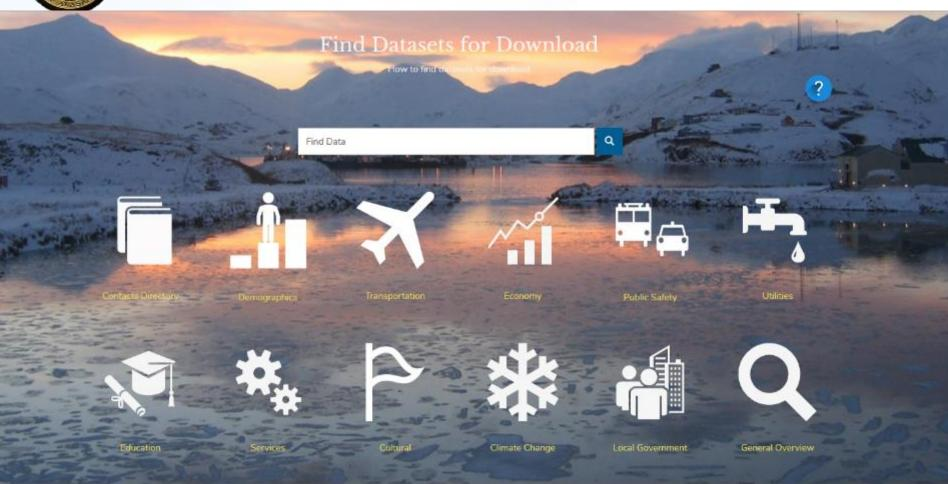
This site is best used in Mozilla Firefox or Google Chrome.

Navigation Menu

Use the navigation menu to submit a subject data request or provide feedback using the buttons below.

sta for Download Interactive Applications DCRA Website D

The DCRA Data Portal



Interactive Applications

Apps provide guided and interactive access to information and tools for citizens to understand their communities. We recommend exploring the apps below for helping engage around specific goals and initiatives - as well as encourage people to create their own stories and apps using the Build Your Own Map app.

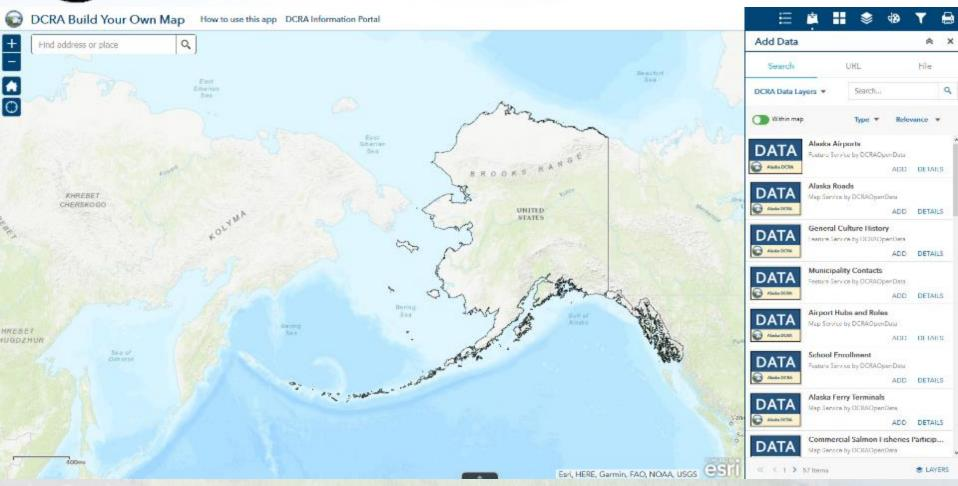








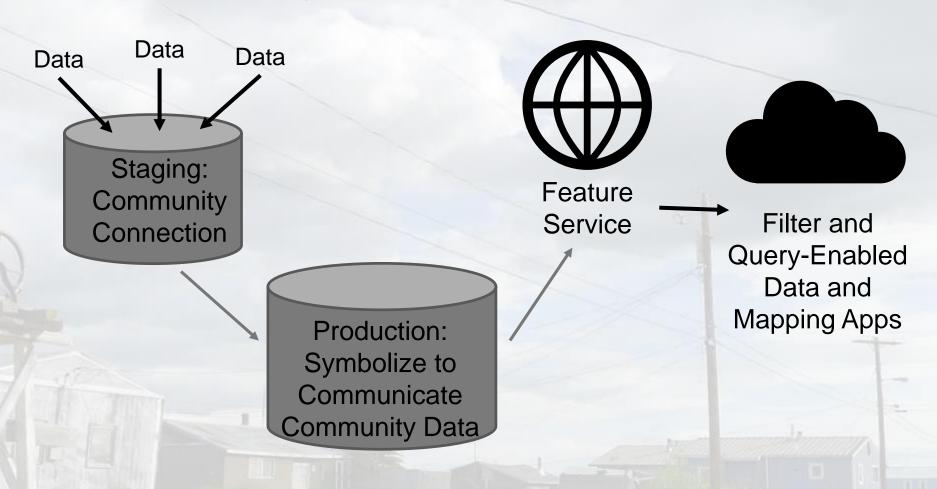
The DCRA Data Portal





Platform Design

ArcGIS Enterprise + ArcGIS Online





Challenges

Variation in schema, symbology, naming conventions of places and entities across source agencies



Solution: Direct download

Current Release of ArcGIS Online (Group Layers, html 5, etc.)



Solution: Web AppBuilder for Developers Catering to former Community
Database Online users



Solution: Data for Download section and Community Storymaps

Supporting users' transition into a new GIS framework



Solution: Betatesting process and formal trainings Bandwidth issues across Alaska



Site Roadmap: Where to find what


Community-specific **Community Storymaps** overview of up-to-date ("the CDO within the information? Data Portal") See how a community Build Your Own Map and compares to statewide and other Interactive Maps regional communities? See how a particular pattern is distributed Build Your Own Map and other Interactive Maps across the state? Find data about a Data for Download, specific topic on more Interactive Maps, or communities? **Community Storymaps**





What are the drop-out rates for schools in districts compliant with Alaska Native Language programs?

What has been the population trend since the 1950's in Alaska's urban



What do you want to know?

Which communities had a bed tax in 2016?

What was the median household income for those communities?

Where do most commercial fishing permit holders live?



